# Water Services Investment and Balanced Regional Development

Niall Cussen
Principal Adviser (Planning)
DECLG



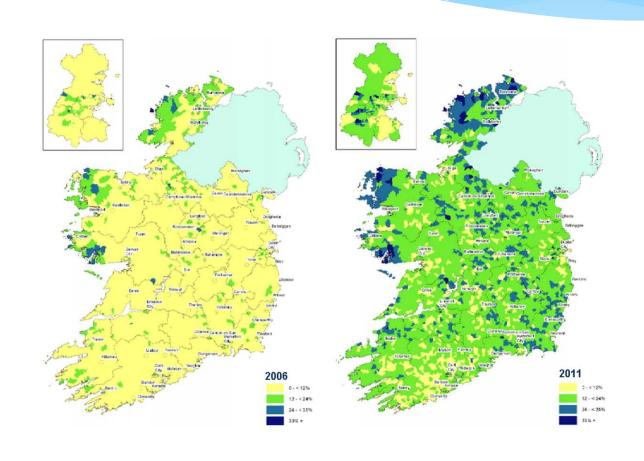


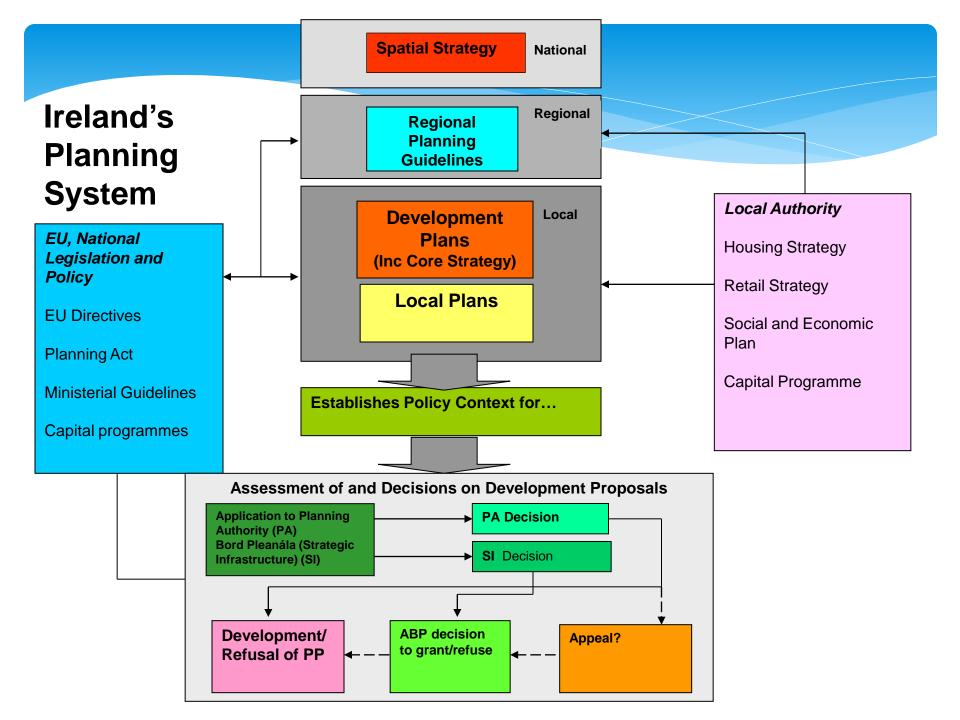




## **Achieving Balanced Regional Development: A Context**

# Census 2006 and 2011 - Unemployment





# Regional Development in Ireland: What Worked/Didn't













Difference?

Plan Led vs Speculative development...

### **Improving Planning in Ireland and Regional Development**

- Ensuring right development happens in right places and at right time
- Co-ordinating public and private sector activity to create the conditions where enterprise and job creation flourishes
- Anticipating and meeting needs of all sectors/community:
   Employment, Housing, Infrastructure, Environment,
   Community
- Focus: building communities strengthening economies, alignment of investment priorities (Irish Water and planning dimension)









#### **Transformative Developments in Spatial Planning**

• National Level: NSS(2)/National Planning Framework - Creation of Irish Water

• Regional Level: Regional Assemblies

Regional Spatial and Economic Strategies

Local Level: City/County Plans (Spatial – Place based)

**Local Economic and Community Plan** 

(Actions)

• Governance: National Oversight Audit Commission

Office for Planning Regulation





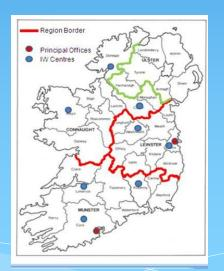




#### **Regional Development Dimension to Water Services**

- 8 Regional Authorities and 2 Assemblies to be replaced by 3 Regional Assemblies
  - West/Northwest
  - Southern
  - Eastern Midland
- Key Task: Preparation of <u>Regional Spatial and</u> <u>Economic Strategy</u> to replace current regional planning guidelines from 2016 onwards
- Extensive existing analysis (Regional Indicators Report)
- Irish Water planning regions align













- Infrastructure is sufficient to achieve the RPG or Development Plan target for 2016
- Some development may proceed (subject to altered operational procedures or future investment in infrastructure) which will accommodate the RPG or Development Plan target for 2016
- Investment in infrastructure is required to accommodate the RPG or Development Plan target for 2016





# **Regional Indicators Report 2013**





Figure 4.4 - Water & Wastewater capacities per Gateway, Hub and Tier 1 Settlement (T1). 54

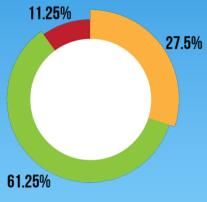


Figure 4.8: Water Capacity for all RPG Settlements (2013)

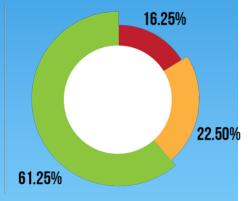


Figure 4.9 – Wastewater Treatment Capacity for all RPG Settlements (2013)









Comhshaol, Pobal agus Rialtas Áitiúil Environment, Community and Local Government

#### **Alignment of Planning and Irish Water Investment**

Planning process and Irish
 Water must work together as provided for under Water
 Services Act 2014

Scope to enhance WSA 2014
 providing through
 "Assessment of Spatial
 Planning Requirement"









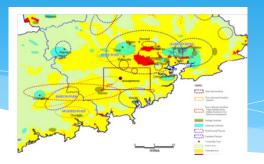




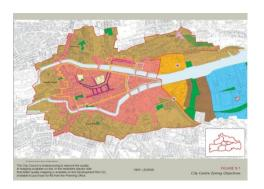
#### **The Development Plan and Water Services Investment**

Mapping of Resources, Significance, Sensitivities [Ecology, Heritage, Flooding, Scenery]

- Description of population targets and growth areas
- Mapping of Zoning and Objectives [landuse, Infrastructure]
- \* Zoning confined to urban areas
- Environmental Assessment [SEA and AA]
- \* Needs certainty around timing of infrastructure delivery!!



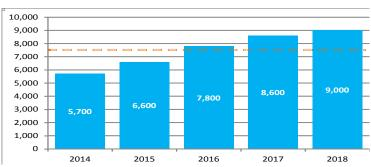




#### A Word on the Dublin Housing Task Force...

- Housing Agency report on Future Housing Requirements projects that a minimum of 37,700 dwellings are required in Dublin over the next 5 years
- Immediate supply requirement of 5,663 units in 2014 in the Dublin Region, which rises to a per annum requirement of 8,970 units in 2018
- Dublin: immediately available for development 12,785 houses and 7,925 apartments = circa. 3 years supply
- Further study necessary





#### Planning Bill 2014: Assessment of Spatial Planning Requirement

- 1. IW/LA/RA work together to determine key spatial policy requirements (DECLG co-ordination and CER input)
- 2. NSS/RPG: strategic context, take account of likely development housing, employment, environmental quality objectives and objectives in relation to <u>spatial balance</u> and <u>patterns of spatial development</u>
- 3. Identify the critical water services related infrastructure requirement and summarise nationally/regionally
- 4. Input to Water Services Strategic Plan









#### **IRELAND PLANNING POLICY HEIRARCHY 2016+**

STRATEGIC OBJECTIVES

#### **National**

Planning Framework 2016-2026

#### **Regional**

Spatial and Economic Strategy

City and County Development Plans

Local Economic and Community Plans

Local Area Plans Area Based / Local Development **DETAILED PROPOSALS** 









#### **Summary**

- Reform of local government, planning, water services delivery - opportunity for more strategic/effective approach
- WS Planning and Spatial Planning process need to take account of each other in an iterative and integrated manner (much initial work complete)
- Opportunities: Water Services Strategic Plan and future National Planning Framework/Regional Spatial and Economic Strategy
- Planning Bills 2014 will further develop legislative
   SN pframework





